





Better Decisions for Your Business

How to drive your business forward with ultra-precise weather forecasts





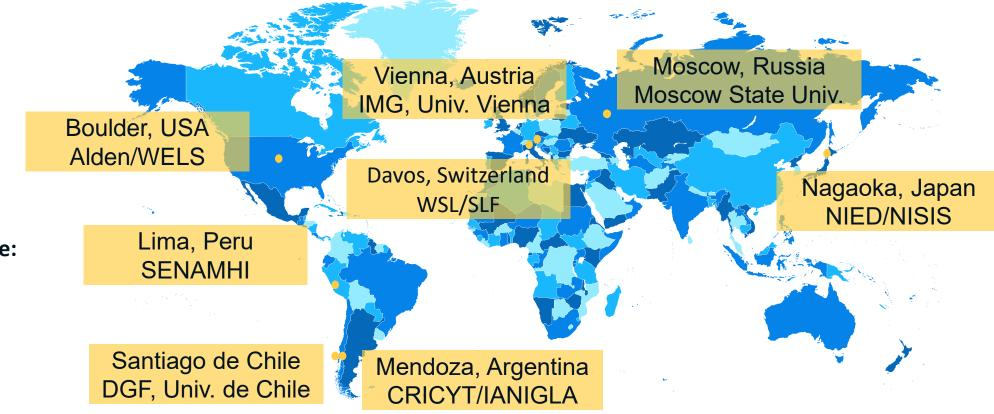








Solution by a Team of Internationally Leading Experts



International Expertise:

- Meteorology
- Geoinformatics
- Snow Science
- Software Development





MetGIS: A Meteorological Revolution!

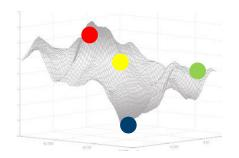
Meteorological observation data

Conventional forecast systems

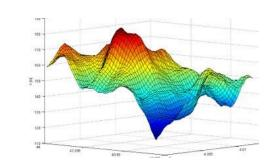


Limit of conventional forecasts





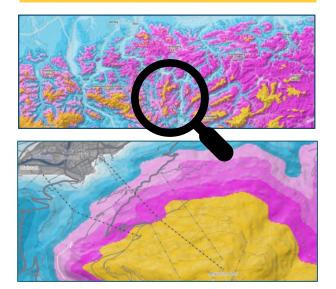
High resolution terrain data



MetGIS®

Ultra-precise weather forecasts (up to 30 m resolution)









Industry Focus



Websites, apps & infoscreens



Energy (solar, wind, hydro)















Review: MetGIS Products and Services

Weather APIs:

- Point API: for point forecasts
- Maps API: area forecasts
- Historical Weather API
- Long Range Forecast API
- Weather Warnings API



Point API for professional demands



Weather layers for Google Maps & co

Turnkey graphical solutions:

- MetGIS Pro+ Weather Dashboard
- PDF weather reports
- PDF Ski Cockpit



MetGIS Pro+: Interactive forecast maps



Individual PDF weather reports





Point API - point-based Weather API for Websites, Apps and Business Applications

```
- Info: {
      Description: "MetGIS Point API, Package "smart" v 1.0;
     all data correspond to local time",
      Forecast_Calculated_LocalTime: "2017-10-
     02T10:37+02:00",
      Forecast Calculated UTC: "2017-10-02T08:37+00:00"
- Current: {
     Temperature: 11.2,
     PrecipitationTotal_Intensity: 0,
     WindSpeed: 27,
     Temperature_Unit: "°C",
     SunSet: "2017-10-02T18:31+02:00",
     SunRise: "2017-10-02T06:55+02:00",
     PrecipitationSnow_Intensity: 0,
     Icon: "sunny.png",
     WindDirection: "SE",
     PrecipitationRain Intensity: 0,
- Forecast hourly: {
   + ForecastTimes LocalTime: [...],
    Temperature: [
         14.8,
```



Calculated on the basis of exact coordinates and altitudes (not on geo tags, zip codes, etc.)



Highest data quality, even in the most remote regions worldwide



Easy to implement (JSON)



Many special weather parameters for specific industries







Maps API - add extremely detailed weather layers to existing map applications





World innovation: <100 m resolution & super zoom



Tiles (PNG), Vector data (PBF) and numerical point data (UTF Grids)



Forecast layers for the next 72 hours

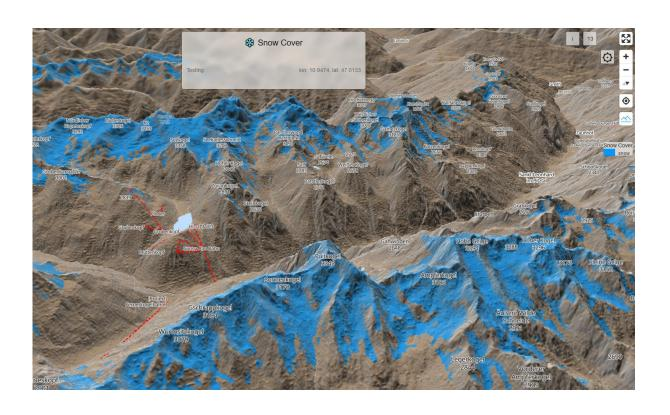


New: Snow cover and precipitation radar included in Maps API





Maps API – Snow Cover Maps







Based on data from



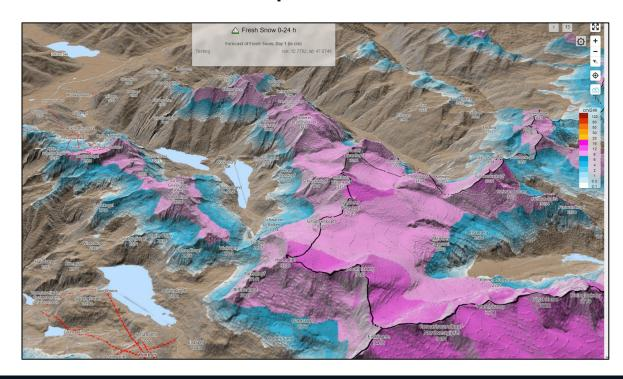
- various satellites,
- high resolution terrain models,
- and the fresh snow forecast

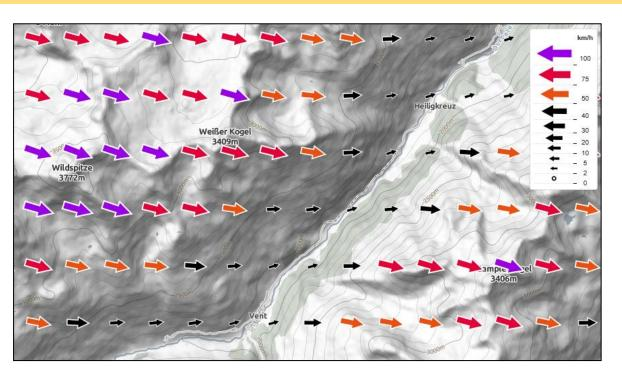




Maps API – Some visualization examples

Fresh snow forecast maps



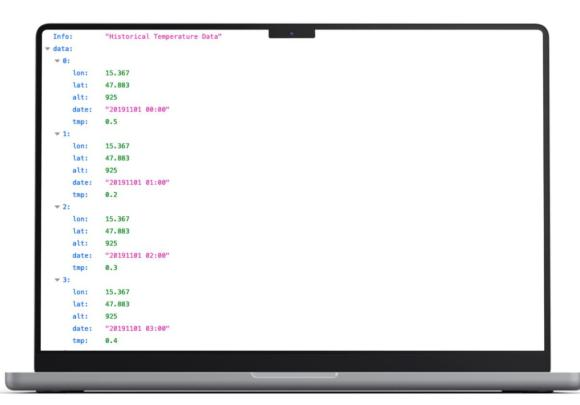


Wind forecast maps





Hist API – Historical Weather Data





Historical weather data in high resolution of less than 1 km



Fast download via link, or simple API integration



Perfect for AI applications



Available in JSON or CSV format







Long Range Forecast API - weather forecasts for the next 7 months





Different time resolution of the forecasts (month or day)



More flexibility thanks to long-term planning options



Use cases in various sectors, e.g. agriculture, tourism, energy, logistics




Available in JSON format







Weather Warnings API - Early warnings for your safety





Official warnings from the European weather services, available via API in GeoJSON format



4 warning levels



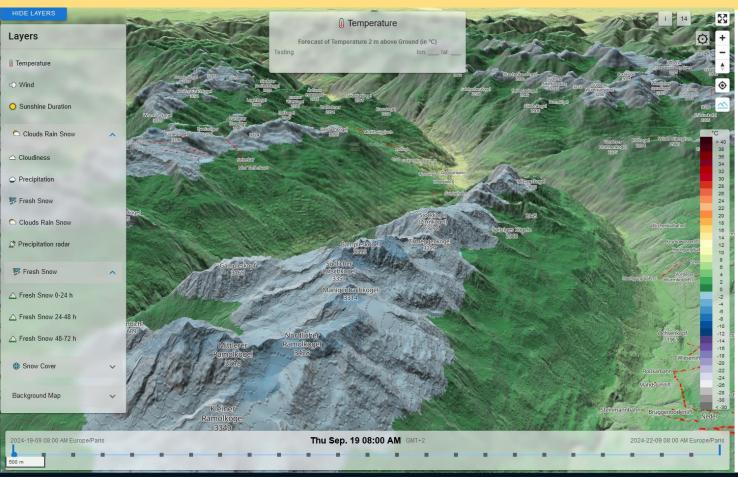
Alternative:
Customizable global early warnings
for various output channels



Warning content: Heat stress, cold stress, heavy rain and snowfall, black ice, thunderstorms and much more.



MetGIS Pro+: your revolutionary interactive weather dashboard





Weather overview for your area of interest, zoomable to resolutions of up to 30 meters



Turnkey solution, available 24/7 online via your web browser



Click on any map location for 10-day forecasts in daily and hourly resolution



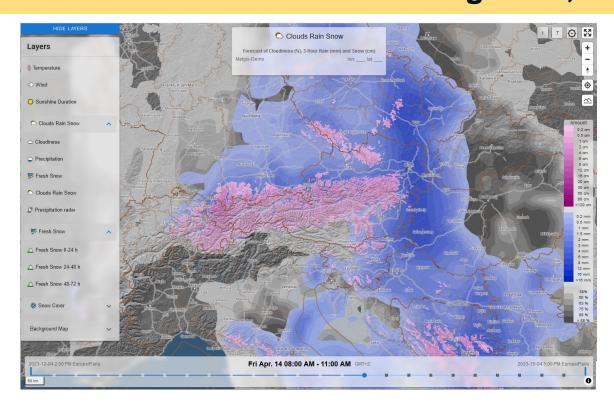
Easy to use for all personnel, no training required

Brand new feature: 3D Visualization!



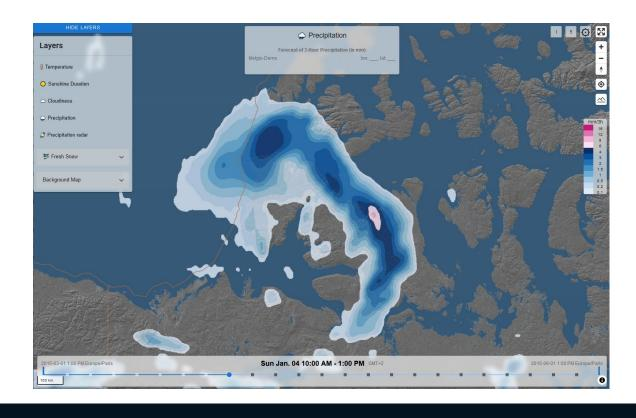


MetGIS Pro+: all weather at a glance, 24/7 online



Combined map: clouds (grey), rain (blue), snow (pink)

Available world-wide, even for remote regions

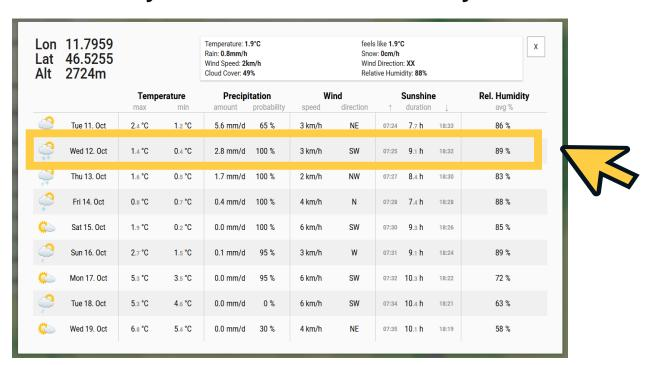




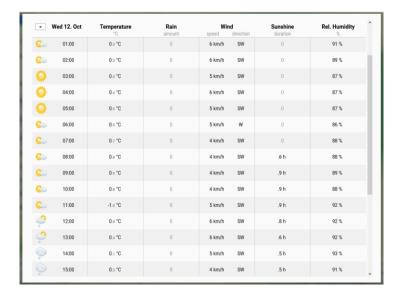


MetGIS Pro+: 10-day forecast chart for all map locations

Daily weather for the next 10 days



Select a day to see the forecast in hourly resolution



Click on any point of the map for precise 10-day forecasts.





PDF Weather Reports: daily updated in your email inbox





Precise weather report, delivered daily to your email inbox



For use on PC, smartphone or as a printout (PDF)



Combines forecast texts and weather graphics



Available in several languages for any forecast point worldwide







Some of our many prominent customers:











esa



























Please visit metgis.com to learn more about our solutions.

MetGIS GmbH

Lange Gasse 16/18 1080 Vienna, Austria



metgis.com





Dr. Gerald Spreitzhofer CEO



S metgis-office

